

0 Project Points

Sale Boundary

Area 1

Area 2

(R

Area

Rock Source

Roads

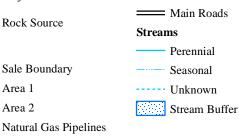
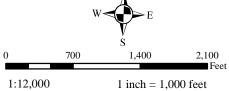


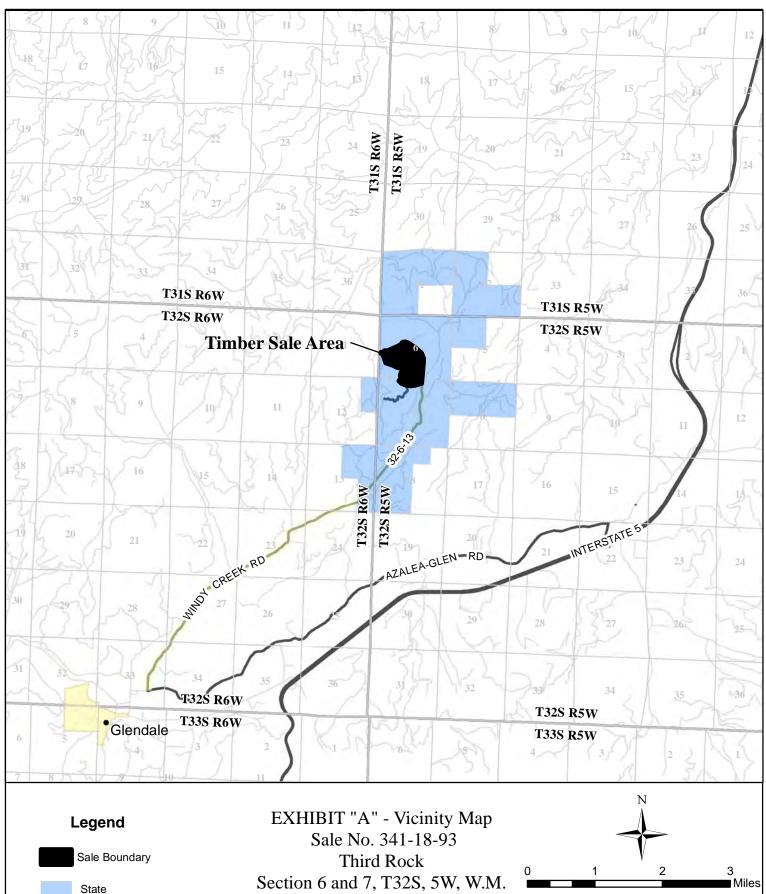
EXHIBIT "A"

Sale No. 341-18-93 Third Rock Section 6 and 7, T32S, 5W, W.M. Douglas County, Oregon Regulated Use Area DG - 2 100% Board of Forestry Lands Net Acres - 125



The information shown on Exhibit "A" map(s) are approximate locations. Exact locations of features represented by map symbols will be determined on site and shall depend upon the conditions that exsist on site. Activities shall be conducted based upon features determined on site rather than features shown on maps.

Electric Transmission Lines




City Limits

Roads

Haul Route

Main Roads

Section 6 and 7, T32S, 5W, W.M. Douglas County, Oregon Regulated Use Area DG - 2 100% Board of Forestry Lands Net Acres - 125



are approximate locations. Exact locations of features represented by map symbols will be determined on site and shall depend upon the conditions that exsist on site. Activities shall be conducted based upon features determined on site rather than features shown on maps.