

EXHIBIT A

FOR TIMBER SALE CONTRACT # 341-16-49
 CAT'S MEOW
 PORTIONS OF SECTIONS 23 & 24, T2N, R5W, W.M.
 WASHINGTON COUNTY, OREGON

Forest Grove District GIS
 November, 2015

This product is for informational use and may not be suitable for legal, engineering, or surveying purposes.




Legend

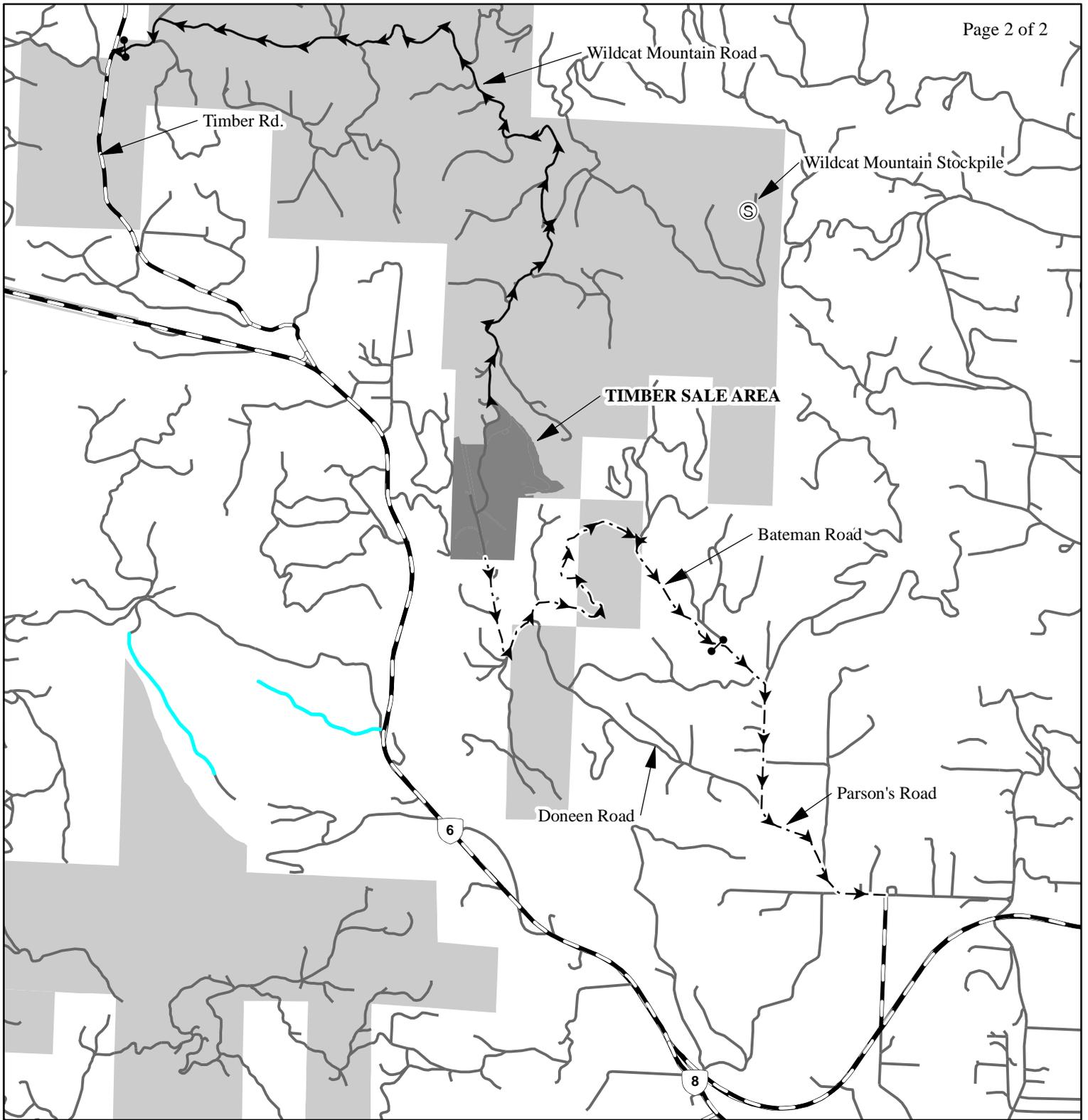
- Timber Sale Boundary
- Paved Road
- Surfaced Road
- Unsurfaced Road
- Type F Stream
- Type N Stream
- ▨ Stream Buffer Boundary
- ▨ Stream Buffer
- Electric Transmission Lines
- - - ODF Property Boundary
- Section Line

1:12,000

1 inch = 1,000 feet



APPROXIMATE NET ACRES = 86



Legend

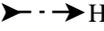
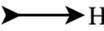
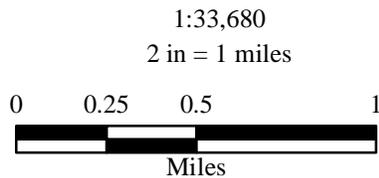
-  Timber Sale Area
-  Haul Route (Summer Haul Only)
-  Haul Route (Winter Haul)
-  Paved Road
-  Surfaced Road
-  ODF Ownership
-  Stockpile Site
-  Gate

EXHIBIT A
 VICINITY MAP
 FOR TIMBER SALE CONTRACT # 341-16-49
 CAT'S MEOW
 PORTIONS OF SECTIONS 23 & 24, T2N, R5W, W.M.
 WASHINGTON COUNTY, OREGON



Forest Grove District GIS
 November, 2015

This product is for informational use and may not be suitable for legal, engineering, or surveying purposes.